*River Policy Network* Conference 15 January 2013, Nagoya

# Estuary policies in Europe and Japan



All unnamed photos: © ICPDR, Zinke, PAN Parks



Dipl. Biogeogr. Alexander Zinke Environment consultant, Vienna

# Rivers are multiple use areas that need complex management


















Modern EU policy on environment



**Environmental Impact Assessment** (EIA) Directive (1985) and Strategic EIA Directive (2001);

Birds Directive (1979) and Fauna-Flora-Habitat Directive (1992), both resulting in the *Natura 2000* network of sites for biodiversity and nature conservation (based on <u>scientific</u> <u>criteria</u>; <u>no deterioration</u>: maintain or restore the "Favourable Conservation Status" of threatened species and habitats);

Water Framework Directive (2000) for water and river <u>basin</u> management (need to achieve "good <u>ecological</u> and chemical status" at all rivers, groundwater and <u>coastal waters</u>);

Flood Risk Directive (2007) to assess, manage and reduce the risks at rivers and coasts.

Marine Strategy Framewk. Dir (2008) incl. coast but not estuar.

Natura 2000 sites Alpine biogeographical region Atlantic biogeographical region Black Sea biogeographical region Boreal biogeographical region Continental biogeographical region Mediterranean biogeographical region world: Pannonian biogeographical region Steppic biogeographical region

Largest network of protected areas in the 26.000 sites of more than 750.000  $\text{km}^2$  = 18% of EU land area

More than 2200 sites (> 45.000 km<sup>2</sup>) are protected coastal and estuary habitats

## EU Guidance on Birds and Habitat Dir. for Estuaries and Coastal Zones (2011)

- "Estuaries and coastal zones are among the most productive ecosystems in the world, with both **high ecological and economic values**.
- They are of prime importance for wildlife, especially migrating and breeding birds and of **major value** as nursery grounds **for commercially important fish**.
- They offer a wide variety of **ecosystem services**: shoreline stabilization, nutrient regulation, carbon sequestration, detoxification of polluted waters and supply of food and energy resources <u>(Millennium Ecosystem Assessment, 2005</u>).
- As a result they provide a wide range of **economic benefits** to many sectors, including fishermen, industrial complexes, tourism and recreation.
- They are amongst the most dynamic and complex ecosystems in the world, made up of a wide range of **different habitats in an ever-changing mosaic structure**. E.g sand banks, mudflats and sand flats, salt marshes and at their coastal edge sand dunes, coastal lagoons, shallow inlets and bays, reefs, islets and small islands, sandy beaches, sea cliffs.
- Most of these habitat types are protected under the Birds and Habitat Directives: overlap with WFD!"

## EU Guidance on Birds and Habitat Dir. for Estuaries and Coastal Zones (2010)

#### **Key recommendations**

- The design of plans or projects should always be based on **achieving dual goals of both Natura 2000 conservation and socio-economy** according to the '<u>working with nature</u>' concept (*integrated planning*).
- **Damage prevention** or avoidance measures should always be preferred to compensation measures.
- Pre-assessments to evaluate the potential for impact of a plan or project on Natura 2000 sites should always be foreseen.
- Thorough and timely **stakeholder consultation** is always recommended in order to prevent the raising of objections during the project permitting process.
- In case of any **remaining minor scientific uncertainty** with regard to the effects of a project or the related mitigation or compensatory measures, there should be a **pre-defined and validated scheme to monitor the actual impacts and a framework to adapt** the mitigation and compensation measures to the actual impacts.



## EU Water Framework Directive (WFD)

### Key principles:

- Integrated management of water resources on the basinwide scale, including coastal waters
- Taking into account and addressing all pressures and impacts (incl. information gaps )
- Legal requirement is to achieve by 2015 (2021/2027) the environmental objectives (good water status/potential)
- Basis: Comprehensive status reports (2005) and River Basin Management Plans incl. a Programme of Measures (2009; ev. 6 years) to achieve WFD objectives

## From theory to reality



Law: Maintain and, where needed, restore existing water and nature to achieve the *good quality* status. Exemptions are possible but actually very difficult to justify.

- The **European Commission** (arm of EU law) regularly assesses progress and the derogations chosen:
- In case of non-compliance, it regularly takes governments, to the **European Court of Justice**.

E.g. in November 2012 the EC required the Austrian Government - after its loss of habitats and populations of a protected wetland bird in two sites - to set aside a new Natura2000 area: <u>promptly</u>!



## **Danube River Basin**



The most international river basin world-wide (19 countries).
2nd largest river basin in Europe: 801,463 km<sup>2</sup>, 81 M people
Danube: 2857 km (2415 km navigable), discharge: 6500 m<sup>3</sup>/s

## **Danube River Protection Convention**

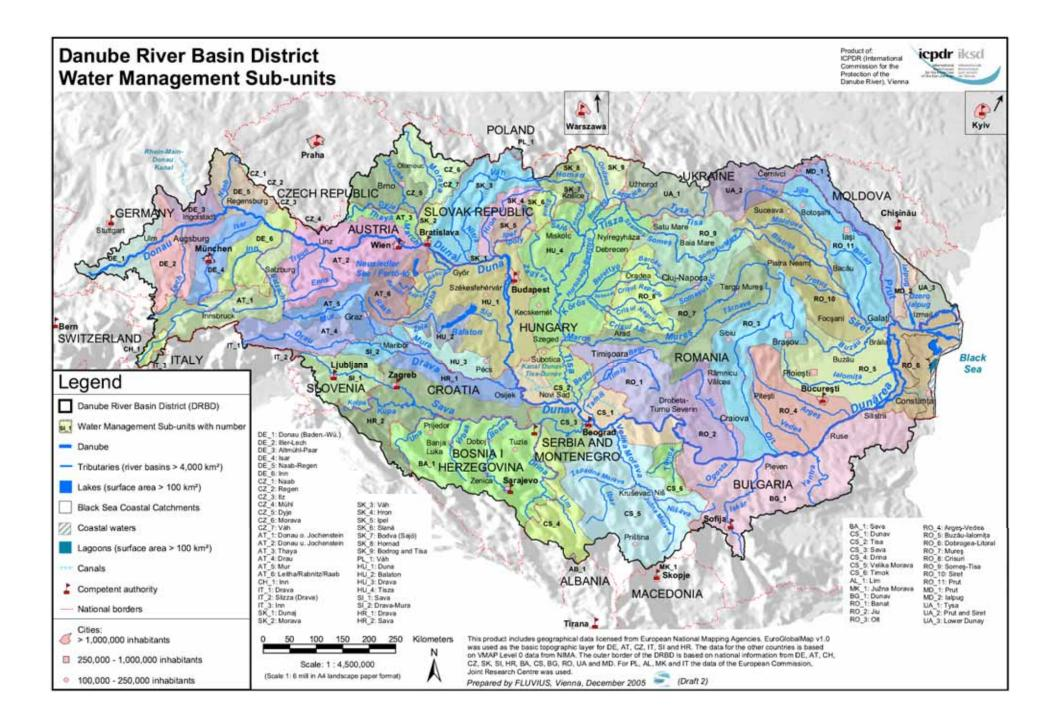
Since 1994 the legal frame for cooperation to assure the protection of water and ecological resources and their sustainable use in the Danube River Basin.

Joint platform: Intl. Commission for Protection of Danube Basin

#### **Danube River Basin District: Overview**



This IC/PDR product is based on national information provided by the Contracting Parties to the IC/PDR (AT, BA, BG, C2, DE, HR, HU, MD, RO, RS, S1, SK, UA) and CH, except for the following: EuroGlobalMap V2.1 from EuroGeographics was used for national borders of AT, C2, DE, HR, HU, MD, RO, S1, SK and UA: ESRI data was used for national borders of AL, ME, MK, Struttle Rader Topography Mission (SRTM) from USGS Seamless Data Distribution System was used as topographic layer, data from the European Commission (Joint Research Centrel) was used for the order border of the DRBD of AL, IT, ME and PL.




## Human activities damaged the Danube region waters





### International Danube Basin Plan (WFD)



#### ⇒ Plus: Transboundary GW bodies of basin-wide importance



Key Drivers: Navigation, Hydropower, Flood Protection, Water Supply

## **Pros and Cons**


### "Ecology" includes the quality status of

- ✓ Hydromorphology (water dynamics, sediments)
- ✓ Fish
- Zoobenthos (water insects) and
- Phytoplankton.

### **EU-wide assessment 2012 of WFD implementation**

Impressive improvement of knowledge and action But also delays, low ambition and incorrect interpretation Need of re-balancing the country plans and actions **EC Water Blueprint** (Nov. 2012): country-specific enforcement

# **<u>Objective</u>:** Restore longitudinal and habitat continuity interruptions



Basic concept:

- Reference conditions (prevention of new dams and obstacles)
- 2. Near-natural bypass channels
- 3. Technical bypass
- 4. Artificial migration facilities

# <u>Objective:</u> Restore lateral connectivity interruptions

Example 1: Wetland disconnection (red colour shows flooding water)



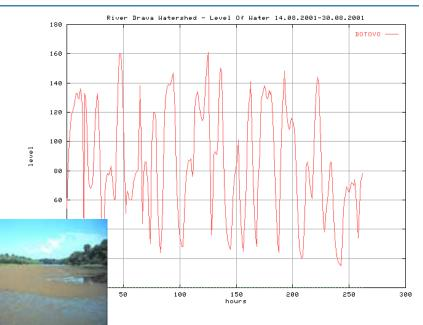


Example 2: Major side-channel interruption by groynes and river engineering

## Heavily modified water bodies: Achieve "good ecological potential" e.g. for hydrological alterations

Example 1: Large impoundments disturbe the discharge regime during low flow and frequent floods





Example 2: Hydro peaking (>50 cm above and below the natural water level)